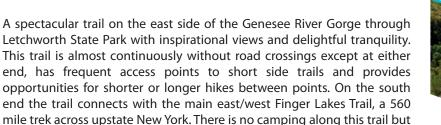
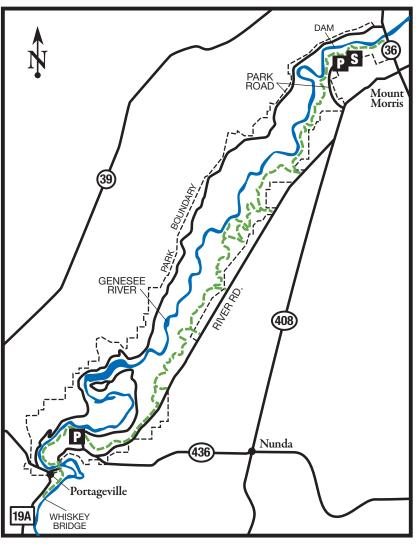
Finger Lakes Trail, Letchworth Branch Mount Morris, NY

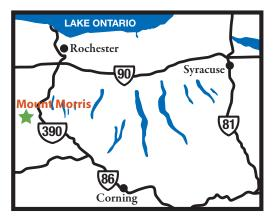
a nice long rest at a scenic spot can certainly provide a quiet break.

Distance 1-6 miles **Difficulty** ★ ★ ☆









There are 12 access points to the 26-mile Letchworth Branch which goes from the Genesee Valley Greenway in downtown Mt. Morris all the way to Whiskey Bridge, south of Portageville, along the east side of Letchworth State Park.

The majority of signed access points are along River Rd, which runs between the gorge and NY 408, or the Mt. Morris Dam Visitor Center, or the park road just past parking area for Parade Grounds, or NY 436 just before the river bridge, heading south.

GPS Coordinates 42° 43.799 -77° 54.327 Mount Morris Dam Trail Head

Key: **S** = Start **P** = Parking



